



18 March 2024

PRELIMINARY SATELLITE-DERIVED FLOOD IMPACT ASSESSMENT



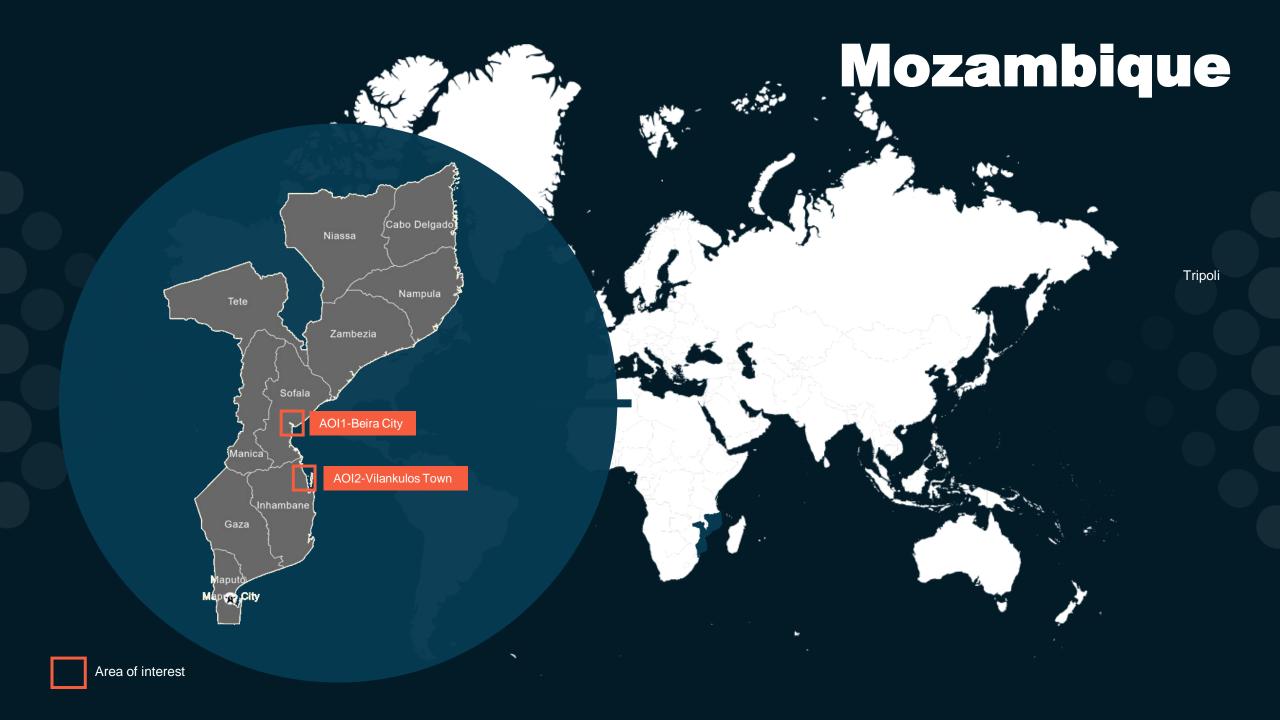
Vilankulos Town, Vilankulo Disrict, Inhambane Province and Beira City, Cidade Da Beira District, Sofala Province Mozambique

Status: Standing flood water observed in Beira City, Cidade Da Beira District, Sofala Province

Further action(s): Continue monitoring







AOI 1-1: BEIRA CITY, CIDADE DA BEIRA DISTRICT, SOFALA PROVINCE

Image center: 19°50'09"S 34°49'59"E





Flooded structures observed






AOI 1-2: BEIRA CITY, CIDADE DA BEIRA DISTRICT, SOFALA PROVINCE

Image center: 19°49'49"S 34°50'19"E





No major flood and no major damage could be observed





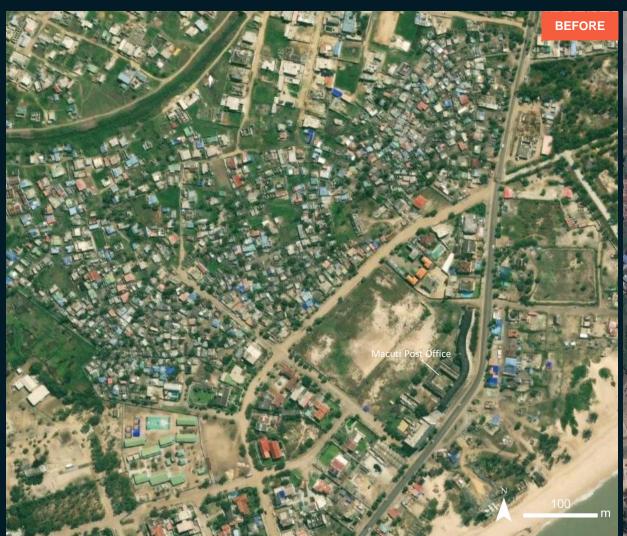
AOI 1-3: BEIRA CITY, CIDADE DA BEIRA DISTRICT, SOFALA PROVINCE


Image center: 19°50'26"S 34°53'50"E

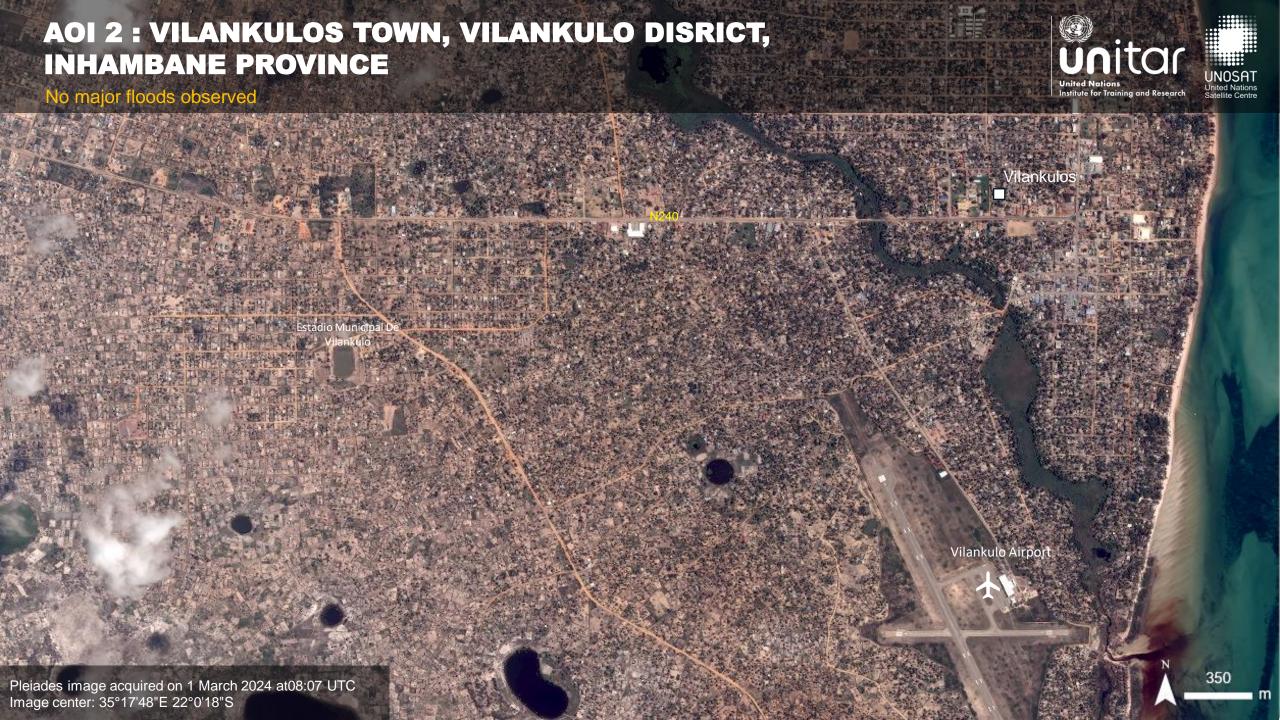




No major floods and no major structural damage could be observed







AOI 2-1: VILANKULOS TOWN, VILANKULO DISRICT, INHAMBANE PROVINCE

Image center: 35°19'10"E 22°1'18"S





No major flood and no major structural could be damage observed



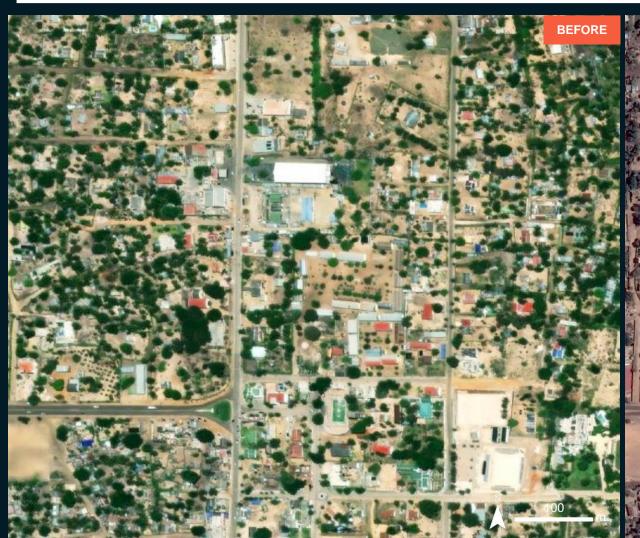
AOI 2-2 VILANKULOS TOWN, VILANKULO DISRICT, INHAMBANE PROVINCE

Image center: XXXXXXX





No major flood and no major structural damage could be observed





SUMMARY OF FINDINGS



- Flooded structures were observed in Beira City, Cidade Da Beira District, Sofala Province, as of March 17, 2024.
- No major damage has been observed in Beira City, Cidade Da Beira District, Sofala Province, as of March 17, 2024.
- No major flooding and no major structural damage has been observed in Vilankulos Town, Vilankulo District, Inhambane Province, as of March 17, 2024.

COPYRIGHTS & SOURCES



Data sources:

(1) Satellite Data (Post): Pleiades Imagery Dates: 17 March 2024

Resolution: 50 cm

Copyright: © CNES 2024

Source: Airbus Defence and Space

(2) ESRI Basemap

(3) Ancillary data

Boundary data: Mozambique INE (Instituto Nacional de Estatistica) http://www.ine.gov.mz/ Census 2007 data from WFP Geonode, cleaned by UN OCHA ROSEA. Maputo City districts added from SALB boundaries by OCHA.

Waterways: OpenStreetMap Populated place: OpenStreetMap

Analysis: United Nations Satellite Centre (UNOSAT)
Production: United Nations Satellite Centre (UNOSAT)



@UNITAR.unosat

in /UNOSAT





UNOSAT, United Nations Institute for Training and Research (UNITAR)
7 bis, Avenue de la Paix, CH-1202 Geneva 2, Switzerland

T +41 22 917 4720 E unosat@unitar.org www.unosat.org