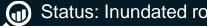
16 Aug. 2022





PRELIMINARY SATELLITE-DERIVED FLOOD ASSESSMENT

Banjul, Kanifing, Brikama, and Kerewan, Gambia



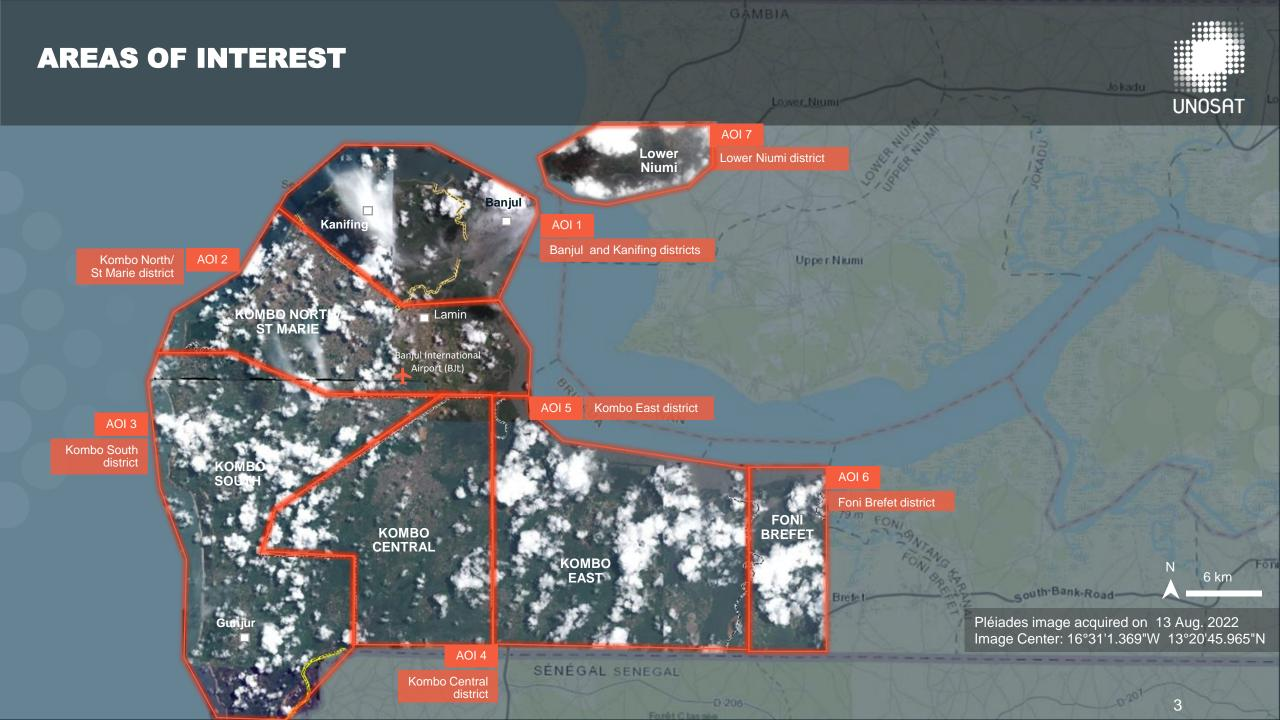
Status: Inundated road and affected structures observed

Further action(s): Continue monitoring









AOI 1-1 BANJUL CITY, BANJUL DISTRICT, BANJUL REGION


Increased water level along the shoreline of the city



Baniu





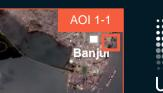




Pléiades image acquired on 15 Aug. 2022 Image Center: 16°34'59"W 13°27'12"N

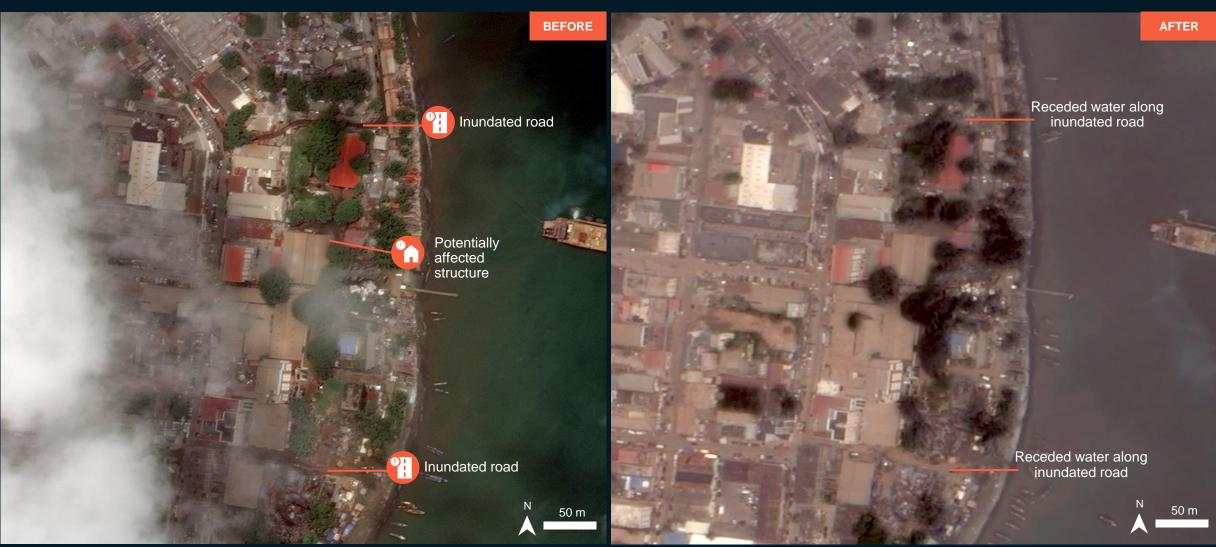
AOI 1-1 BANJUL CITY, BANJUL DISTRICT, BANJUL REGION

Image center: 16°34'16.705"W 13°27'7.276"N





Receded water along inundated roads




GeoEye-1/29 Jul. 2022

Pléiades / 15 Aug. 2022


AOI 1-1 BANJUL CITY, BANJUL DISTRICT, BANJUL REGION

Image center: 16°34'26.013"W 13°26'43.153"N





No floods observed



Pléiades / 15 Aug. 2022

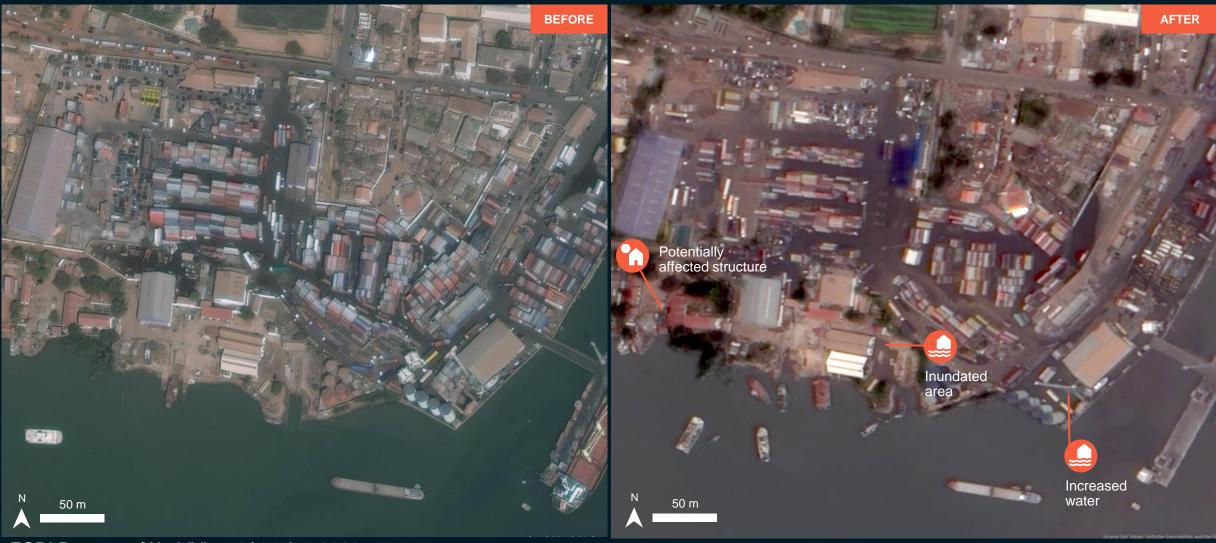
AOI 1-1 BANJUL DISTRICT, BANJUL REGION

Image center: 16°34'33"W 13°26'37"N





Inundated area and affected structures



ESRI Basemap/WorldView-3/14 Jan 2020

Pléiades / 15 Aug. 2022

AOI 1-2 KANAFING DISTRICT, KANAFING REGION

Standing flood water observed





Standing flood water

KANIFING

Standing flood water

Standing flood

150 m

Pléiades image acquired on 13 Aug. 2022 Image Center: 16°42'32.6"W 13°27'23.661"N

AOI 2-1 SUKUTA TOWN, KOMBO NORTH/ST MARIE DISTRICT BRIKAMA REGION



UNOSAT

Standing flood water observed

Standing flood water

KOMBO NORTH/ST MARIE

150 m

Pléiades image acquired on 13 Aug. 2022 Image Center: 16°42'23.176"W 13°24'55.551"N

AOI 2-1 SUKUTA TOWN, KOMBO NORTH/ST MARIE DISTRICT, BRIKAMA REGION

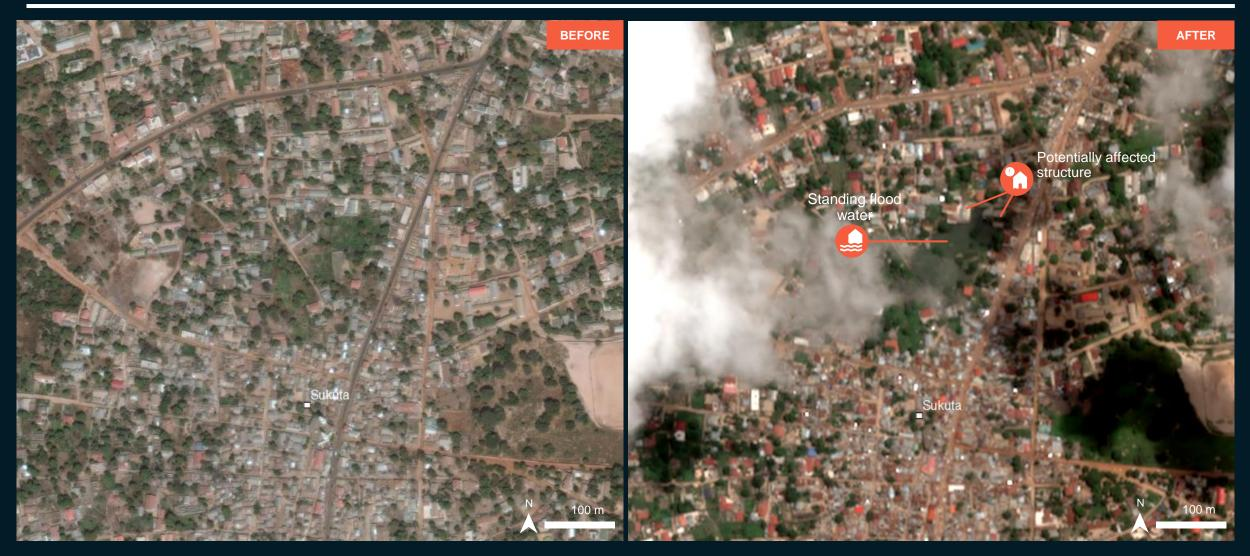
 Image center:
 AOI 2

 16°42'26.984"W
 Kombor North

 13°24'59.282"N
 St. Marie



Standing Flood Water

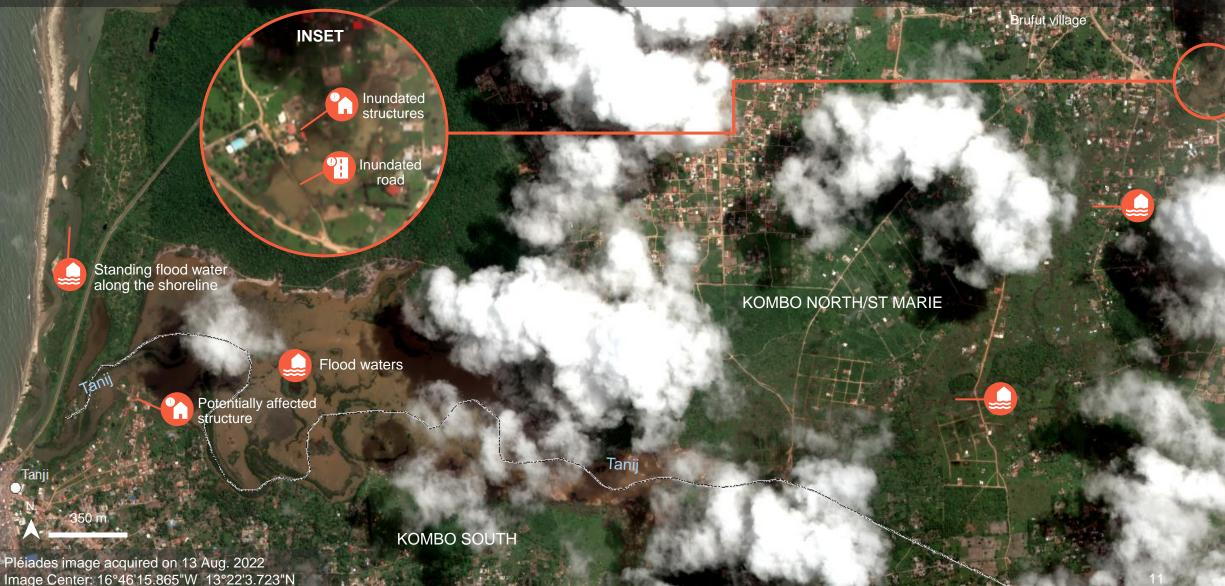


AOI 2-2 KOMBO NORTH/ST MARIE DISTRICT, BRIKAMA REGION





Inundated road and structures



AOI 2-2 KOMBO NORTH/ST MARIE DISTRICT, BRIKAMA REGION

Image center: 16°44'48.209"W 13°22'30.587"N





Inundated road and potentially affected structures





Banjul International Airport (BJL)

NSET

Affected structure

INSET

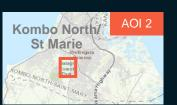
Affected structure

280 m

Pléiades image acquired on 13 Aug. 2022 Image Center: 16°41'53.106"W 13°20'58.094"N

AOI 2-3 KOMBO NORTH/ST MARIE DISTRICT, BRIKAMA REGION

Image center: 16°42'43.744"W 13°21'8.272"N





Affected structures and affected roads

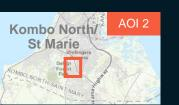


ESRI Basemap/WorldView-3/14 Jan 2020

Pléiades / 13 Aug. 2022

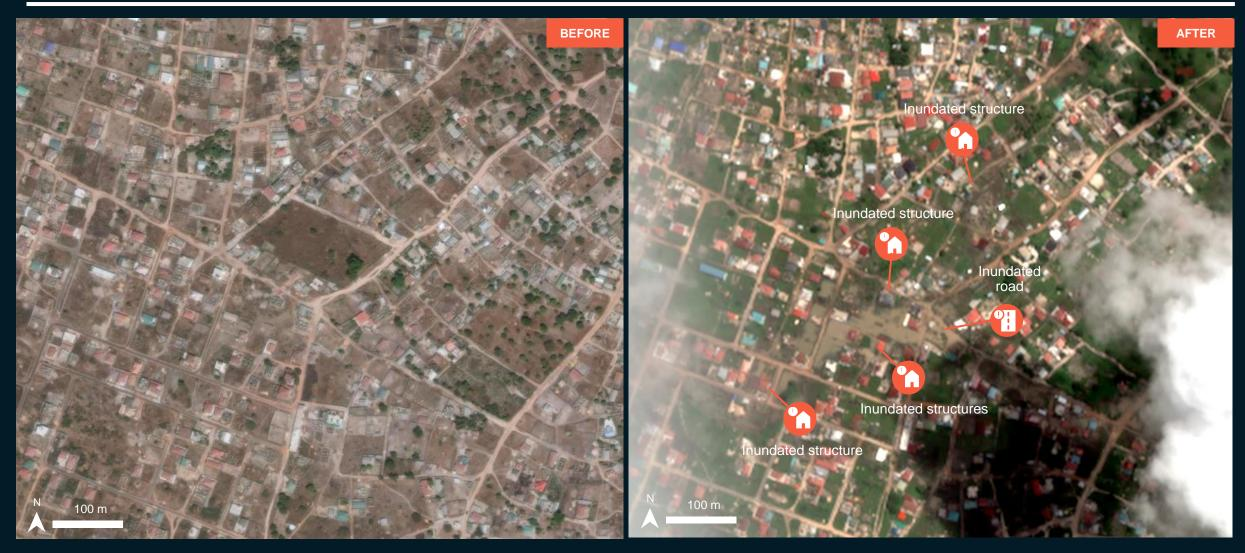
AOI 2-3 KOMBO NORTH/ST MARIE DISTRICT, BRIKAMA REGION

Image center: 16°41'53.039"W 13°21'4.86"N





Affected structures and affected roads



AOI 2-4 BANJUL INTERNATIONAL AIRPORT (BJL) AND SURROUNDING

Kombo North St Marie Bas Bas Bas Bas Bas



Standing flood water

KOMBO NORTH/ST MARIE





AOI 2

INSET

SOUTH

KOMBO CENTRAL

Pléiades image acquired on 13 Aug. 2022 Image Center: 16°37'20.089"W 13°19'41.075"N

1


AOI 2-4 BANJUL INTERNATIONAL AIRPORT (BJL) AND SURROUNDING

Image center: 16°37'12.265"W 13°19'53.696"N





Standing flood water



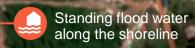
AOI 3-1 BARTUKUNKU VILLAGE, KOMBO SOUTH DISTRICT, BRIKAMA REGION

Bartukunku

Kombo South



anding flood water



Standing flood water along the shoreline

Inundated road

> Inundated road

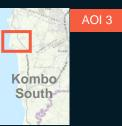
> > Inundated road

200 m

Pléiades image acquired on 13 Aug. 2022 Image Center: 16°47'51.214"W 13°19'32.407"N

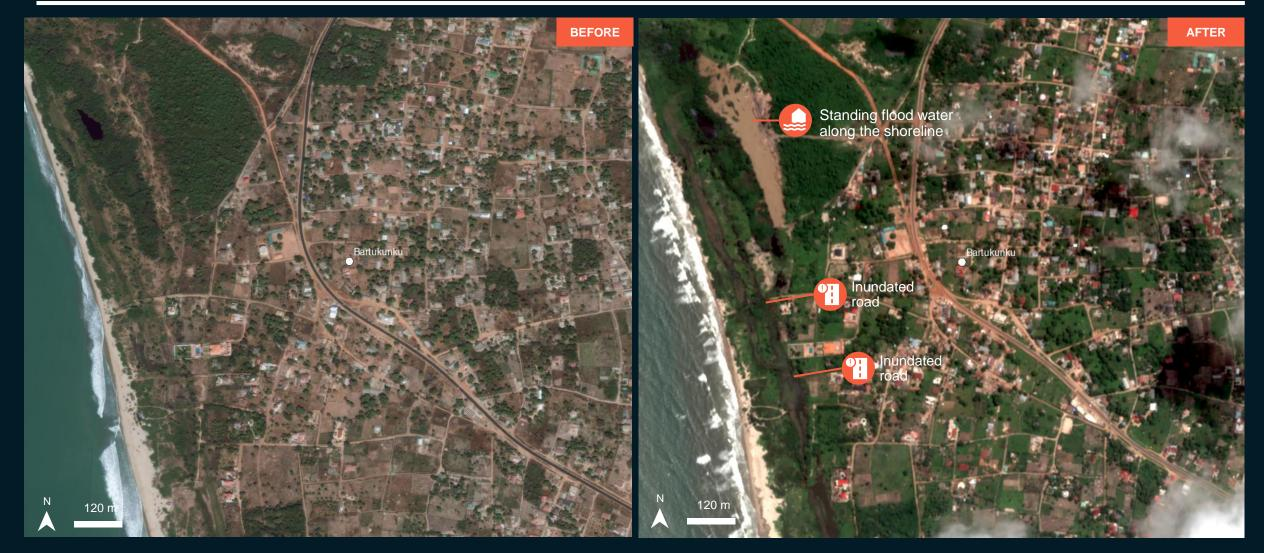
AOI 3-1 BARTUKUNKU VILLAGE, KOMBO SOUTH DISTRICT, BRIKAMA REGION

Image center: 16°47'57.034"W 13°19'34.742"N





Inundated roads



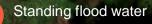
AOI 4-1 DARSALAMI VILLAGE, KOMBO CENTRAL DISTRICT, BRIKAMA REGION

Standing flood water & inundated roads




N

560 m



Affected way/road

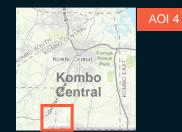


Darsalam

Pléiades image acquired on 13 Aug. 2022 Image Center: 16°39'35.999"W 13°10'59.684"N

AOI 4-1 DARSALAMI VILLAGE, KOMBO CENTRAL DISTRICT, BRIKAMA REGION

Image center: 16°40'13.275"W 13°11'5.294"N





Affected road



ESRI Basemap/WorldView-3/14 Jan 2020

Pléiades / 13 Aug. 2022

AOI 4-2 BRIKAMA TOWN, KOMBO CENTRAL DISTRICT, BRIKAMA REGION

Inundated roads and affected structures.



INSET

road



Inundated road

> INSET Inundated road

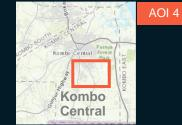
Potentially affected

structure

Pléiades image acquired on 13 Aug. 2022 Image Center: 16°38'9.201"W 13°15'32.505"N 300 m

AOI 4-2 BRIKAMA TOWN, KOMBO CENTRAL DISTRICT, BRIKAMA REGION

Image center: 16°38'20.457"W 13°15'39.013"N





Affected road and affected structure



ESRI Basemap/WorldView-3/14 Jan 2020

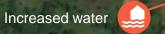
Pléiades / 13 Aug. 2022

AOI 5-1 FARABA SUTU VILLAGE, KOMBO EAST DISTRICT, BRIKAMA REGION

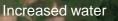




Increased water observed





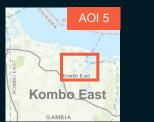


Pléiades image acquired on 13 Aug. 2022 Image Center: 16°28'28.57"W 13°12'14.964"N

24

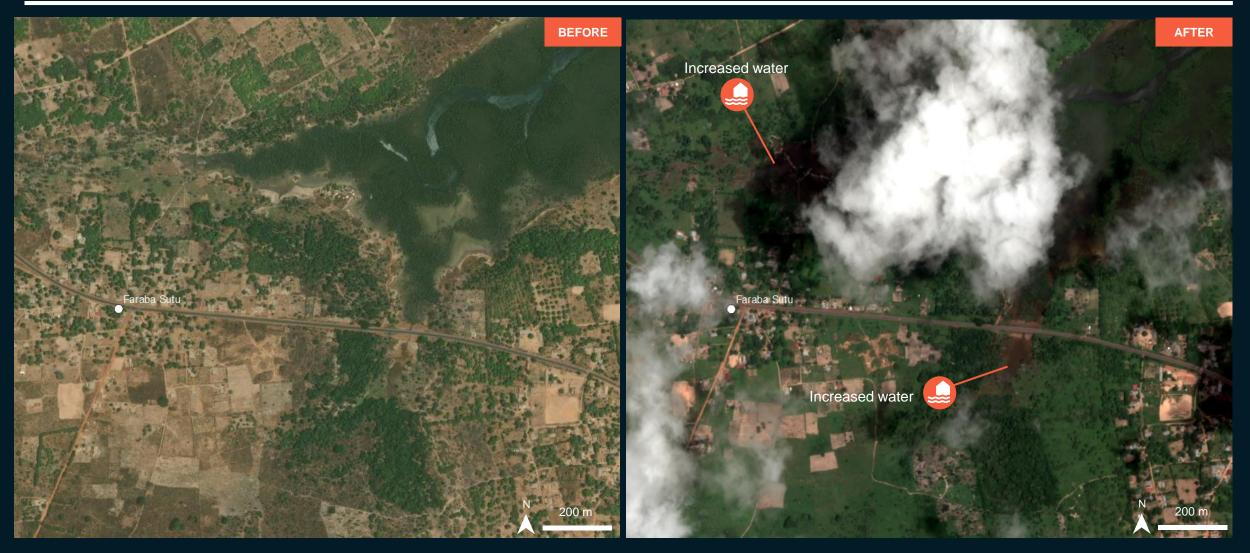
AOI 5-1 FARABA SUTU VILLAGE, KOMBO EAST DISTRICT, BRIKAMA REGION

Image center: 16°28'34.205"W 13°12'16.792"N





Increased water

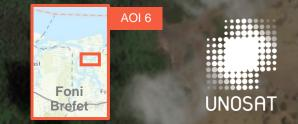


ESRI Basemap/WorldView-3/14 Jan 2020

Pléiades / 13 Aug. 2022

AOI 6 BEREFET VILLAGE, FONI BREFET DISTRICT, BRIKAMA REGION

No flood observed



Berefet



Pléiades image acquired on 13 Aug. 2022 Image Center: 16°22'49.463"W 13°14'39.823"N

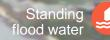
AOI 7- ESSAU VILLAGE, LOWER NIUMI DISTRICT, KEREWAN REGION

Affected structures





Potentially affected structures



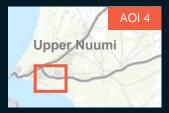
Potentially affected structures

200 m

Pléiades image acquired on 11 Aug. 2022 Image Center: 16°32'0.154"W 13°29'9.538"N

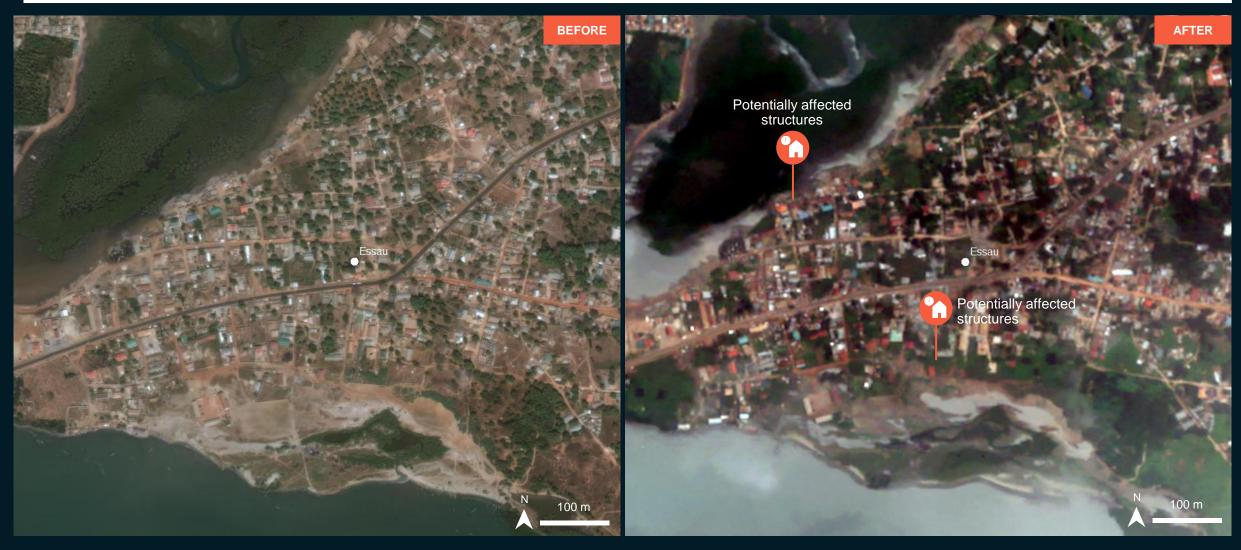
AOI 7- ESSAU VILLAGE, LOWER NIUMI DISTRICT, KEREWAN REGION

Image center: 16°32'9.358"W 13°29'1.767"N





Potentially affected structures



ESRI Basemap/WorldView-3/14 Jan 2020

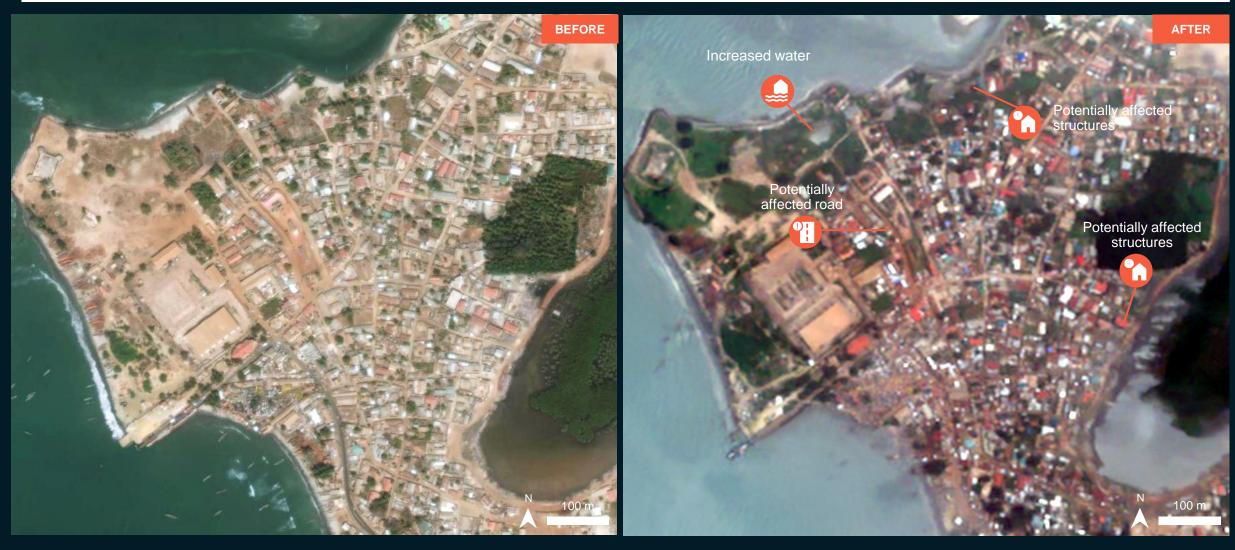
Pléiades / 11 Aug. 2022

AOI 7- ESSAU VILLAGE, LOWER NIUMI DISTRICT, KEREWAN REGION

Image center: 16°32'44.001"W 13°29'12.058"N



Inundated road and affected structures



SUMMARY OF FINDINGS

Banjul and Kanafing districts

- Receded flood water along inundated roads and potentially affected buildings observed in Banjul City as of 14 Aug 2022;
- Increased water along the shoreline observed in Banjul City, Banjul District as of 15 Aug 2022;
- Standing flood water observed in Kanifing District as of 13 Aug 2022;

Kombo North and Saint Marie districts

- Standing flood water and potentially affected structures observed in Sukuta Town as of 13 Aug 2022;
- Standing flood water, affected structures and inundated roads observed as of 13 Aug 2022;
- Standing flood water in the vicinity of Banjul International Airport observed as of 13 Aug 2022;

Kombo South district

• Standing flood water and inundated roads in the vicinity of Bartukunku Village observed as of 13 Aug 2022;

Kombo Central district

- Standing flood waters and inundated roads observed in Darsalami Village as of 13 Aug 2022;
- Inundated roads and affected structures observed in Brikama Town as of 13 Aug 2022;

Kombo East district

• Increased water extent observed in Faraba Sutu Village as of 13 Aug 2022;

Foni Brefet district

- No floods observed in Berefet Village as of 13 Aug 2022;
- Inundated roads and affected structures observed in Essau Village as of 13 Aug 2022.

COPYRIGHTS AND SOURCES



Data sources:

(1) Satellite Image (Post-event)

Satellite : Pléiades image Imagery Date : 11,13, and 15 Aug. 2022 about 11:00 UTC Resolution : 50 cm Copyright: © CNES (2021), distribution by Airbus DS Source: Airbus DS

(2) Satellite Image (Pre-event)

ESRI based map

(3) Ancillary data

Populate place: OpenStreetMap Administrative boundaries: WFP

Analysis: United Nations Satellite Centre (UNOSAT) Production: United Nations Satellite Centre (UNOSAT)





UNOSAT, United Nations Institute for Training and Research (UNITAR)7 bis, Avenue de la Paix, CH-1202 Geneva 2, Switzerland

T +41 22 917 4720 E unosat@unitar.org www.unosat.org