24 June 2022



### PRELIMINARY SATELLITE-DERIVED DAMAGE ASSESSMENT KHOST EARTHQUAKE (21 June 2022, Mw 6.2)

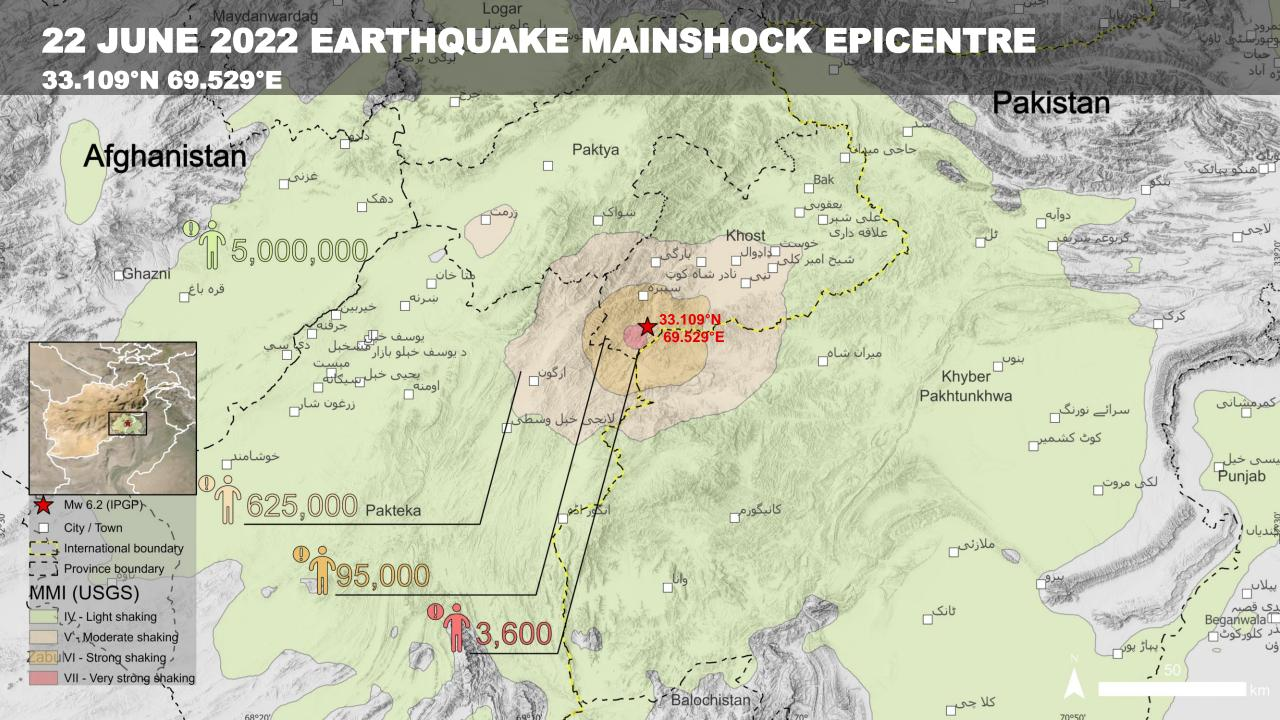


Paktika and Khost Provinces, Afghanistan

Status: Destroyed and damaged structures observed.









### Afghanistan Earthquake Overview

A 6.2 magnitude shallow depth earthquake (~6km) struck the eastern part of Afghanistan on June 21 2022, at 01:30 local time. The earthquake epicentre was located 160km southeast of the capital city of Kabul in Afghanistan's eastern provinces of Pakteka, SW of the city of Khost close to the Afghanistan-Pakistan borders.

#### Damage

Two provinces have been badly affected: Pakteka and Khost, and within these provinces most destruction and deaths has been reported in the districts Gayan and Barmal (Gyan and Birmil on inset map – page 2). According to media reports dozens of villages are severely affected.

#### Deaths and Injuries

Several <u>sources</u> have reported more than 1000 deaths and 1500 injured with numbers expected to rise.

## AOI 1 SPERA DISTRICT, PAKETA PROVINCE (Epicentral area)

Image center: 69°29'22"E 33°8'6"N





#### Damaged structures and shelters observed





Worldview-2 / 09 June 2021

Worldview-3 / 23 June 2022

## AOI 1 SPERA DISTRICT, KHOST PROVINCE (~13 km from the epicentre)

Image center: 69°28'52.896"E 33°12'6.383"N





#### Damaged structures observed





Worldview-2 / 09 June 2021

Worldview-3 / 23 June 2022

### AOI 1 SPERA DISTRICT, KHOST PROVINCE (~13 km from the epicentre)

Image center: 69°29'20.576"E 33°12'16.611"N





#### Damaged structures observed





Worldview-2 / 09 June 2021

Worldview-3 / 23 June 2022


## AOI 1 SPERA DISTRICT, KHOST PROVINCE (~13 km from the epicentre)

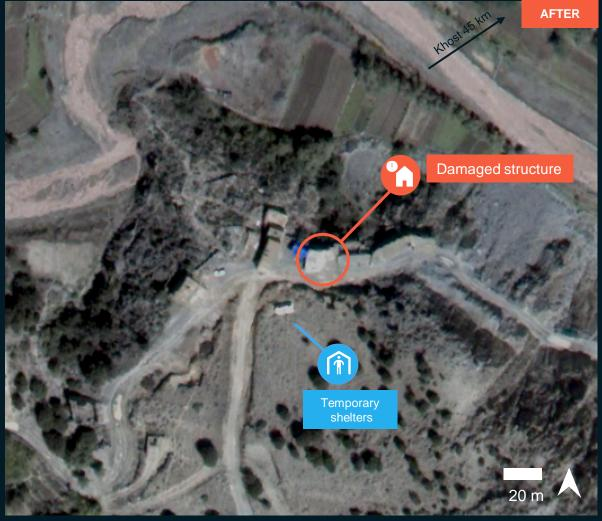
Image center: 69°29'28.046"E 33°12'12.801"N





#### Damaged structures observed





Worldview-2 / 09 June 2021

Worldview-3 / 23 June 2022

# AOI 1 SPERA DISTRICT, KHOST PROVINCE (~9 km from the epicentre)

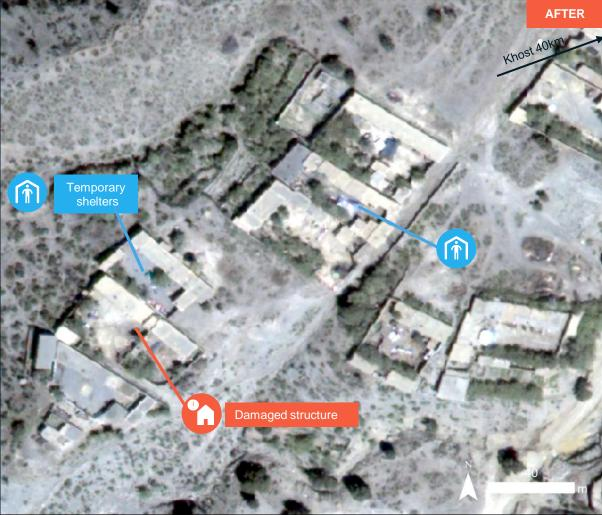
Image center: 69°33'08"E 33°11'27"N





Damaged structures and shelters observed






## AOI 1 SPERA DISTRICT, KHOST PROVINCE (~8 km from the epicentre)

Image center: 69°32'55"E 33°10'37"N





Damaged structure, affected roads and shelters observed





# AOI 1 SPERA DISTRICT, KHOST PROVINCE (~3 km from the epicentre)

Image center: 69°32'57"E 33°07'54"N





Damaged structure and shelters observed





### **SUMMARY OF FINDINGS**



Based on seismic intensities (USGS) and population data (worldpop), about 100,000 people were exposed to strong and very strong shaking in Pakteka and Khost provinces, Afghanistan & Pakistan;

Heavily damaged structures and affected roads can be observed in the epicentral zone as of 23 June 2022;

Temporary shelters observed as of 23 June 2022 in the vicinity of houses.

### **COPYRIGHTS AND SOURCES**



#### Data sources:

(1) Satellite Image (Post-event)

Worldview-3 / 23 June 2022 Copyright: 2022 Digital Globe Source: USGS / HDDS

(2) Satellite Image (Pre-event)

Worldview-2 / 09 June 2021 Copyright: 2021 Digital Globe Source: USGS / HDDS

#### (3) Ancillary data

Earthquake epicentre: Institut de Physique du Globe De Paris (IPGP)

MMI intensities: USGS

Administrative boundaries: Afghanistan Information Management Services, HDX

Populated places: OpenStreetMap

Analysis: United Nations Satellite Centre (UNOSAT)
Production: United Nations Satellite Centre (UNOSAT)







**UNOSAT,** United Nations Institute for Training and Research (UNITAR)
7 bis, Avenue de la Paix, CH-1202 Geneva 2, Switzerland

T +41 22 917 4720 E unosat@unitar.org www.unosat.org